# A Year in the Life of the 2016 Palm Beach County LiDAR Project

Christine Benkly
Palm Beach County ISS / GIS



## Today's Topics

- Why 3D Data?
- Why LiDAR
- What is 3DEP?
- USGS resources
- Partnerships
- The Application Process
- You've been selected...
- Lessons Learned



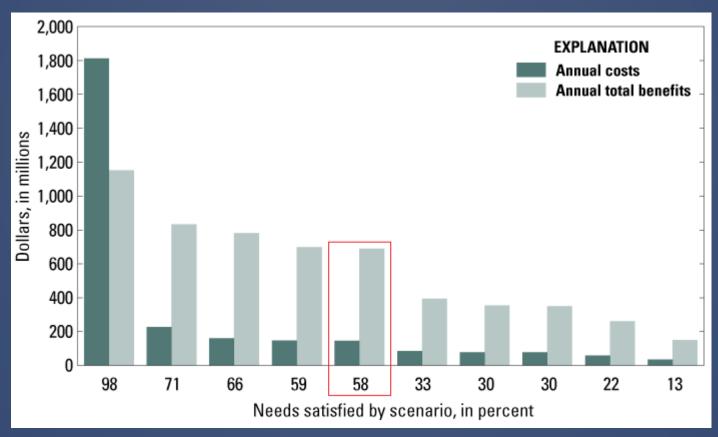
## Why 3D Data?

Flood Risk Management
Infrastructure Management
Natural Resource Conservation
Agriculture
Water Supply and Quality



## Why LiDAR?

#### National Enhanced Elevation Assessment





#### What is 3DEP?

- FY 2014/15
  - 29 awards
  - \$9.8 million
  - Average 36% 3DEP cost share
- FY 2015/16 Priorities
  - No existing data or older than 8 years
  - 3DEP funding partners high priority areas
  - 1,500 5,000 square miles
  - Southeastern coastal areas



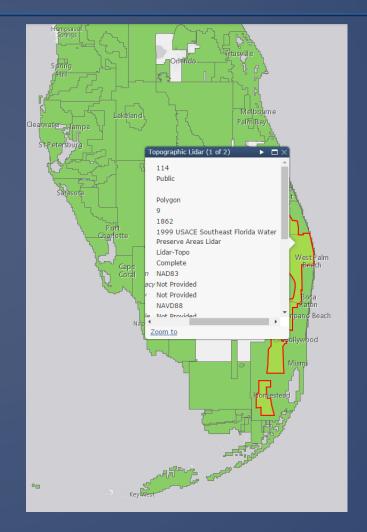
#### **USGS** Resources

- Seasketch
- Public Meetings
- Federal Areas of Interest
- LiDAR Base Specification
- Use existing GPSC contractors
- Pre-proposal submittal and feedback



#### Seasketch







## LiDAR Base Specification



Definitions
Quality levels
Accuracy
Classification
Deliverables



http://pubs.usgs.gov/tm/llb4/pdf/tmll-B4.pdf

#### Partnerships

Cost Share

Palm Beach County 40%

Local Partners 20%

• USGS 40%

Letters of Support

Interlocal Agreements



## The Application Process

- Pre-submittal Application
  - Project Location
  - Project Summary
  - Proposed Funding
- Pre-submittal Feedback
  - Relationship to Identified Priorities
  - Project Funding
  - Technical Approach
- Final Submittal



#### You've been selected...

- Grant acceptance letter
- Joint Funding Agreement
- Draft Task Order
- Technical and costing proposal
- Negotiate costs
- Award contract
- Project kick-off meeting
- Acquisition




#### Lessons Learned

- Involve your legal and contract staff early and often
- Ask the experts
- Be patient




## QL2 - 2 points per sq. meter





## QL1 - 8 points per sq. meter







Christine Benkly, cbenkly@pbcgov.org

